Open Lesson Theme:



"Kazakhstan is my Motherland"

lo "a" class



The aims:

To enrich pupils
knowledge about of Kazakhstan.
To develop pupils skills in
oral speech and reading.
To bring up patriots of our Motherland



Nazarbaev Nursultan Abishevich

He was born in 1940 in the Chemolgan village in the Karasai district of Almaty region.He **Draduated from the Dneprodzerzhinsky Technical College, the Institute of Technology of** the Karaganda metallurgy industrial complex, with a degree in engineering metallutgy. He started his career as a miner in Temirtau and then held key management positions in big companies, cities, and regions of Kazakhstan. He has held high rank positions like that of a Chairman of the Ministers Councul of the Supreme Soviet and the President of the Republic of Kazakhstan. Since December 1991 he the President of the Republic of Kazakhstan.

The State Flag



The State Emblem



The State anthem of the Republic of Kazakhstan







The map of Kazakhstan

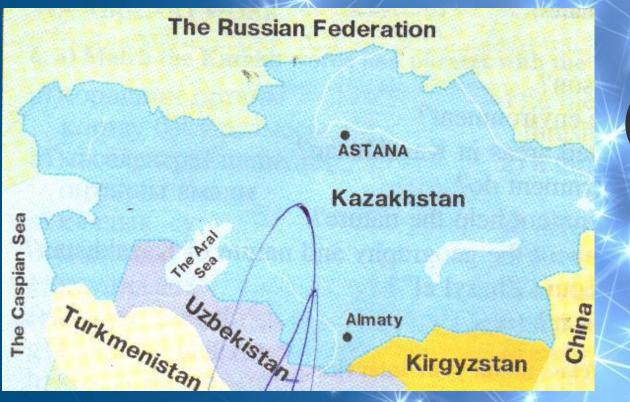































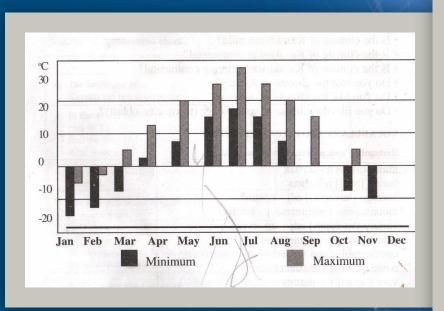


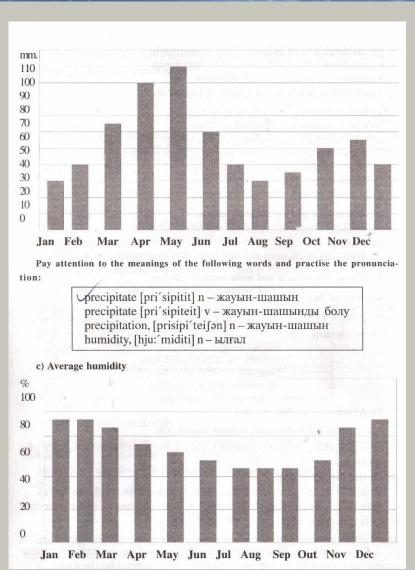
Astana is modern city of the XXI century






The climate of Kazakhstan





The international Red Book



The typical Kazakhstan animals



Read and practise the pronunciston

Share desert reservior Former

жер асты қоры болісу жаңа ат беру қор бұрынғы байлық/ ресурстар құмды дала уран газ

"Kazakhstan"

The Republic of Kazakhstan is situated in the Central Asia. The area of Kazakhstan is 2753000 square kilometres. It is population is about 16 million people. The flag of Kazakhstan consist of 2 colour:blue and yellow. The largest cities are:

Almaty, Karaganda, Shumkent, Pavlodar, Astana.

Kazakh of the offical Language. Kazakhstan bolders

China, Russia, Turkmenstan, Zabekstan and Kirgizia.

The largest lakes are Balkhash, Zaisan, Ala – kol and Tengiz.

The climate of the country is strongly continental.

It is cold in winter and hot in summer.

Answer the guestions

- 1. Where is the Republic of Kazakhstan situated?
- 2. What is the size of the area of Kazakhstan?
 - 3. What can you say about the population of the Republic?
- 4. What is the official language of the country?
- 5. What countries does it border on?

x. Complete the sentences

- 1. The republic of Kazakhstan is
- 2. Its population is
- 3. Kazakh is the
- 4. Kazakhstan
- 5. What

in the Central Asia.

of the country.
China, Russia, Nurkmenstan,
Uzbekstan and Kirgizia.

is this is flag?

Comprehension check

1.Kazakhstan is the second largest country of the Former Soviet Union

- 2.Kazakhstan does not share its border with China.
- 3. The country is rich in mineral resources.
- 4. The population of Astana is not expected to increase
- 5. Residents are happy to share hospitality with their visitors
- 6. The official language is Kazakh
- 7. Russian is the language

of international communication

True False

Look at the blackboard and make up the sentences including these words and numerals:

16,5-

2724 mln kl 2-

1991-

1995-

58.63-

44,36,5-

14-



The words below can help you

Information

Geographical position

Population

Famous people

Capital

Food

Test yourself

```
1.What is the full name of the country?
             A. Russia
               Great Britain
       The republic of Kazakhstan
  C.
             D.
                  China
 2. What is the capital of Kazakhstan?
              A. London
              B. Ankara
              C. Moscow
              D. Astana
  3. Who is the heard of Kazakhstan?
              A. B. Obama 💉
               B. A. Gul
              C. V. Putin
            D. N. Nazarbaev
  4. How many regions in Kazakhstan?
              A.14 oblast
              B.12 oblast
              C.10 oblast
               D. 5 oblast
```

Home task To write a eassay, pupils are telling the proverbs about Motherland



Thank you for you being active at the lesson. You were fine

Self Assessmen

Fair

Good

Excellent